

CITROËN CONNECTED NAVIGATION

TOMTOM



WHAT IS CONNECTED NAVIGATION?



Citroën's connected Navigation offers real time connected services and voice recognition. It's designed to make your journey easier and safer with LIVE Traffic, rerouting and useful information such as fuel price stations, parking avaibility. A useful speedcam feature is also part of connected services which notify you of speed cameras along your route.

Citroën offers a **3 years subscription free of charge** at car purchase. In order to take the best of your navigation system, we recommend you to update the map regularly

6 CONNECTED SERVICES



FOR FASTER JOURNEYS

Always know the fastest route with real-time TomTom Traffic information. Data is updated every 30 seconds. 99% of roads are covered.



HASSLE-FREE REFUELING

Search for service stations on the way or close to your destination and compare the fuel prices.



TOMTON SPEED CAMS

TOMTOM SPEED CAMS ALWAYS ALERTS YOU

on the speed cameras to prevent you from exceeding the limit*.



SEARCH

SEARCH, FIND, GO

As you enter the first few letters, TomTom's Quick Search searches through the address and points of interest databases in the search engine.



PARKING

FIND A PARKING LOT

Don't spend hours going round in circles. Parking assist will find your closest parking lot and indicates the number of places available and the prices.



WEATHE

DON'T LET THE WEATHER CATCH YOU OUT

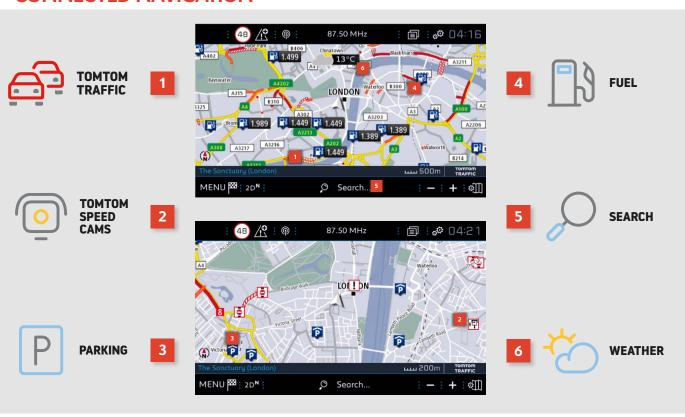
Don't let the weather ruin your journey. Find out how the weather will be like at any time during the day.

KEY FEATURES ON YOUR CONNECTED NAVIGATION SYSTEM

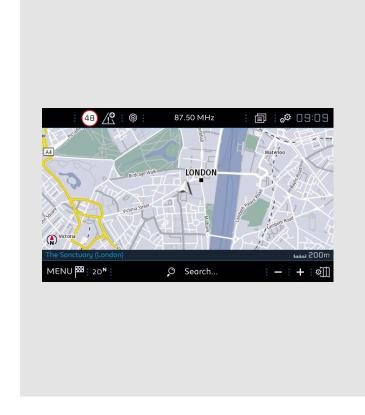
ENJOY IMPROVED TOMTOM SERVICES EVERY DAY

3 YEARS of services and connectivity INCLUDED*

CONNECTED NAVIGATION



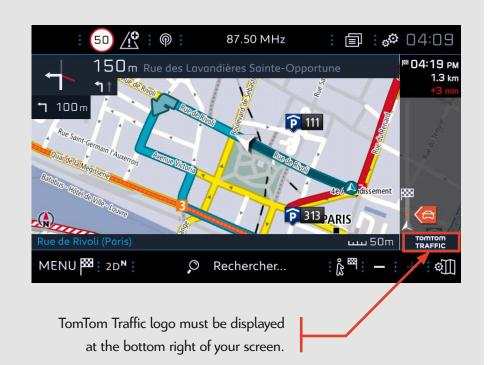
NON CONNECTED NAVIGATION



^{*}If your vehicle is equipped with Citroën Connect Box.

HOW TO...

...KNOW IF CONNECTED SERVICES ARE ACTIVATED



... SUBSCRIBE TO CONNECTED NAVIGATION



To enjoy your Connected Services download the My Citroën app or connect to the Citroën Service Store.

STEP 1:

Download the My Citroën app

STEP 2:

Create your account or log in using existing or My Citroën credentials. (When creating a new account you will receive a validation email to activate your account).


STEP 3:

Add your vehicle by entering VIN (Vehicle Identification Number). You can find it in your registration cards.

STEP 4:

If your vehicle is eligible you will find all the services available in the Services Section in My Citroën app. You can also control the eligibility logging into the Citroën Service Store at this link:

https://services-store.citroen.co.uk/



MAP UPDATE INCLUDED

WHY **UPDATING MAPS**

Every day millions of roads change their names or travel directions or are even closed to drivers.

In a world that is always changing, keep your map updated to ensure you the smoother and more efficient journey as possible.

HOW TO UPDATE YOUR MAPS

Clicking here

or scan this code to discover how to update your maps.



CONNECTED NAVIGATION BENEFITS





FEATURES	MY CITROËN DRIVE	SMARTPHONE NAVIGATION
Lost connection, OFF Line Navigation	✓	-
Screens	1 to 3	Small
Head up display	✓	-
No unwanted advertising	✓	-
Data privacy	✓	-
Quality GPS signal	✓	-
Share destination before going on board	✓	-
Data cost	3 years included	User country
User interface	Attractive	Basic
No specific support for smartphone + cable	✓	

